# Residential/Recreational Home with Ocean Views

and the



SHELLEY McKAY Personal Real Estate Corporation 250-830-4435

ED HANDJA Personal Real Estate Corporation 250-287-0011



SL8 Eagles Cove Discovery Passage, Vancouver Island \$465,000 Canadian



Enjoy oceanfront community living in this drive-to 2500sqft home on a third of an acre, overlooking the beauty of Discovery Passage and surrounded by forest, on the east coast of Vancouver Island.

Eagles Cove is located on the east coast of Vancouver Island along the shores of Discovery Passage just south of Elk Bay, overlooking Kanish Bay and the north end of Quadra. The city of Campbell River is 15 nautical miles south of the development. The location provides quick easy access to the Discovery Islands and mainland inlets which offer great fishing, exploring, boating and wildlife viewing opportunities. It is not uncommon to catch fish right out front of the development during the season. Whales, porpoises and other marine life frequent the area.


Eagles Cove is a recreational residential development, with a variety of oceanfront, ocean view and inland lots. There is



easy access to the waterfront from all lots via a common roadway, and the development is gated at the main entrance for additional security.

Strata Lot 8 is on the northern edge of the development and backs onto Crown land, offering good privacy and views over the forest and out to Discovery Passage. The driveway leads to a large two-sided and covered overheight parking/storage unit on the left and the home on the right. There is plenty of open space for parking vehicles as well as campers, ATVs or boats. This would be a great property for having friends and family to visit!





## 2500sqft 3 bed/2 bath residence | Ocean views | 1/3 of an acre

The 2500sqft 3 bed / 2 bath home was built in 2012. This is a residential-quality build, engineer-designed with incredible attention to detail. All the main systems are completed, with just some finishing details to be added to the home to make the space your own.

The home offers laminate flooring throughout and attractive wood trim. The main floor has the openconcept living space, including the kitchen and great room. A wood stove sits central by the staircase, on a large, black tile surround. The kitchen offers lots of cabintry and counter space, an island, dishwasher, hood range, propane stove and fridge. Fron the great room a sliding door leads to the oceanview deck with clear railings. Lots of windows allow for natural light throughout. One bedroom and a three piece bathroom are also on this floor. The porch entrance to the home has a laundry area and space for outside gear.

Upstairs is a loft master bedroom and a four piece bathroom. The bedroom features one wall of windows over looking the ocean, while a door leads to a deck over the entry porch.


The walk-out basement is partially finished and offers storage and workshop space, with counters and built in shelving.


















Quality designed systems | WETT certified wood stove | Domestic water and sewer system in strata

The home is serviced with propane and a solar power and generator system. All systems have been engineer-designed and permitted where required. There is cell service at the property and wifi would be possible. A security system with video and audio is currently in place and included in the offering.

Strata amenities include domestic water and sewer systems. The water, sewer and foreshore access and maintenance are part of the strata fees. At this time foreshore amenities include a substantial breakwater. There are pilons in place for a dock, which will be part of the strata amenities. At this time, owners are able to moor in the foreshore area, benefiting from the breakwater protection.







This is a very affordable opportunity for anyone that would like to get away to a rural coastal setting yet enjoy the benefits of services and amenities.

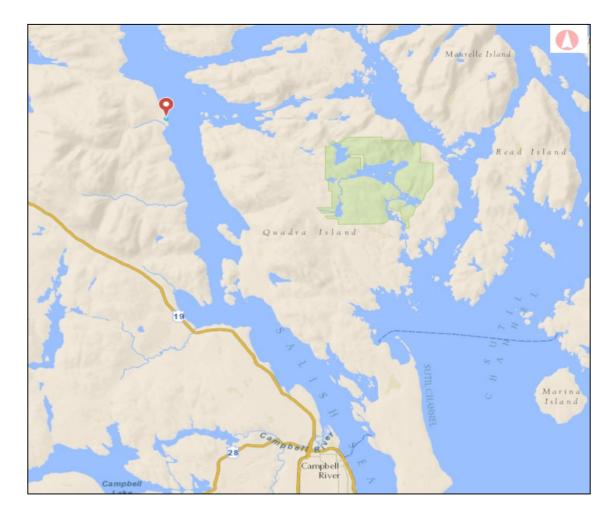
The Eagles Cove development has been approved based on water access only. The forest service road Elk Bay Main does provide good road access, however it is understood that this is limited forest service road access as it may not be active or fully maintained at all times - access and maintenance depends on current forestry activities at any given time. Historically the road has never been inactive.

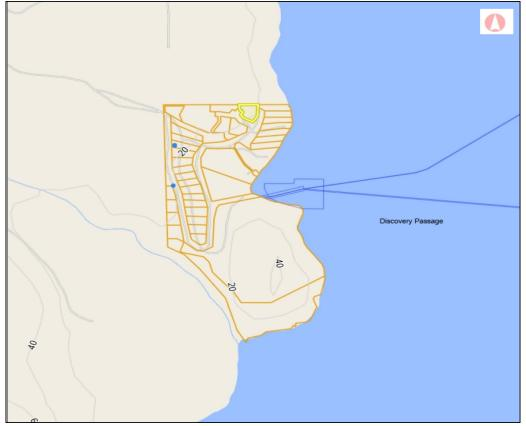
There is Forest Service road access from Highway 19 at the NW end of Roberts Lake. Eagles Cove is approximately 19 km from the junction. The network of Forest Service roads provides access to a number of lakes in the region.

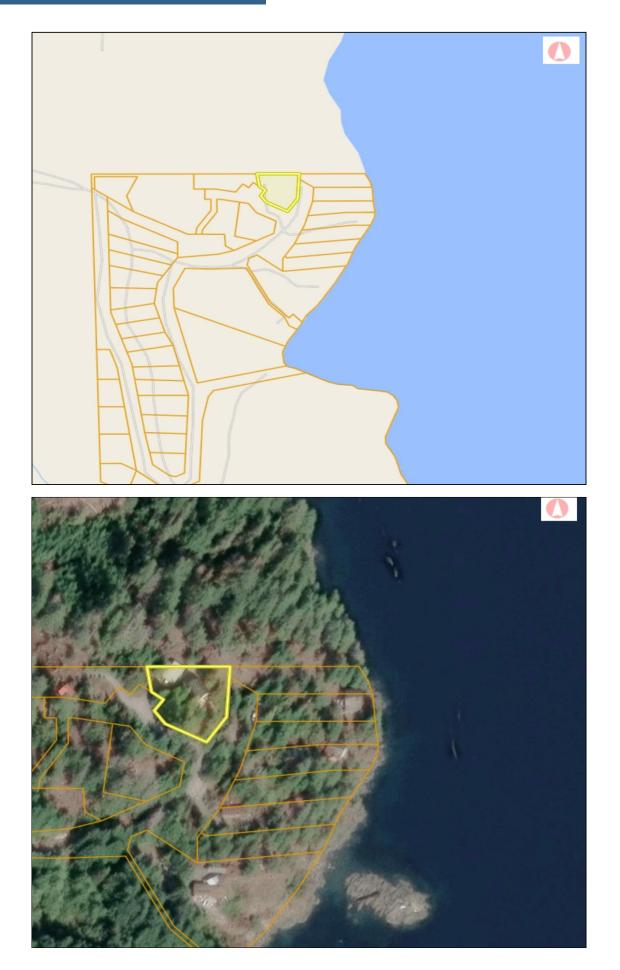
Viewing by appointment only, please respect community residents' privacy













**BYLAW NO. 64** 

## A BYLAW TO ESTABLISH MINIMUM STANDARDS FOR THE SUBDIVISION OF LAND

WHEREAS the Regional District may, pursuant to Part 26, Division 11 of the Local Government Act, regulate and require the provision of works and services in respect of the subdivision of land;

AND WHEREAS the Regional District wishes to establish the minimum standards for subdivisions in the electoral areas;

**NOW THEREFORE**, the Board of Directors of the Strathcona Regional District, in open meeting assembled, enacts as follows:

### 1. TITLE

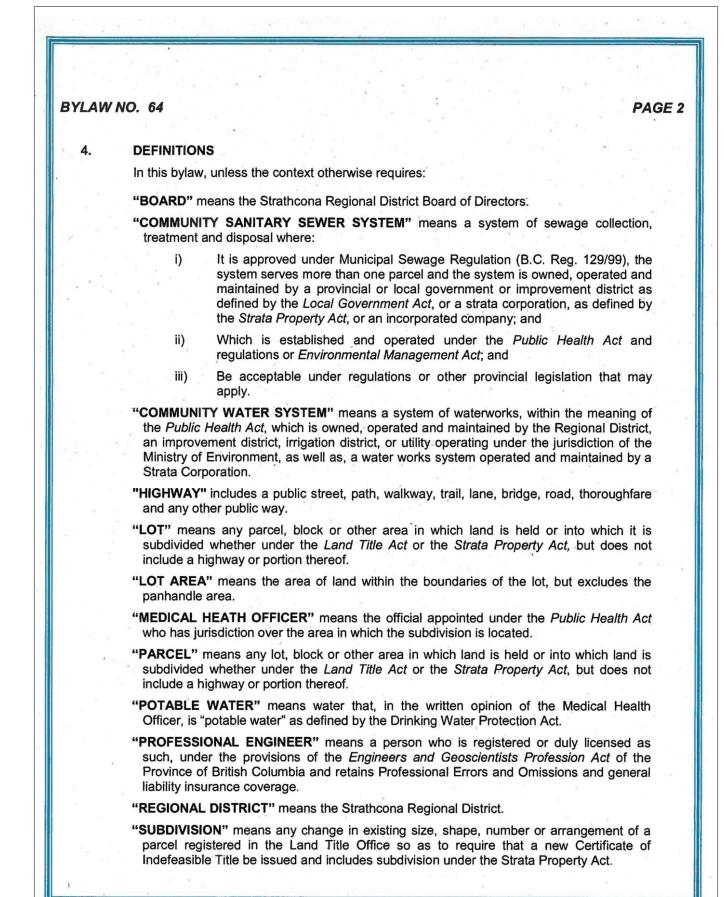
This Bylaw may be cited as "Subdivision Servicing Standards Bylaw No. 64, 2010".

#### 2. APPLICATION

- 2.1 This Bylaw applies to all land located within an electoral area of the regional district.
- 2.2 This Bylaw applies to all subdivisions except:
  - Subdivisions involving only the consolidation of existing parcels or to facilitate a road closure;
  - Subdivisions involving only a lot line adjustment between existing parcels and thereby not increasing the number of parcels;
  - iii) Where the lot is intended for a non-sewage generating use such as unattended utility or navigational structures, public assembly and public utility uses;
  - iv) Where a lot is registered as park or intended for park use;
  - v) The strata conversion of previously occupied residential buildings.

### 3. REPEAL

Bylaw No. 673, being "Campbell River Area Subdivision Control Bylaw, 1983" is repealed.



5.

8.

"WORKS AND SERVICES" means any public service, facility or utility which is required or regulated by this Bylaw and without restricting the generality of the foregoing includes: the supply and distribution of water, collection and disposal of sanitary sewage and drainage water and access roadways.

#### ADMINISTRATION

- 5.1 No land within the Strathcona Regional District shall be subdivided unless in accordance with the requirements of this Bylaw.
- 5.2 Unless otherwise stated in this Bylaw, the subdivision approval procedure and all other subdivision requirements shall be those as administered by the Ministry of Transportation and Infrastructure.

#### 6. SEVERABILITY

If any provision of this Bylaw is found invalid by any court of competent jurisdiction, such decision shall not affect the validity of the remaining portions of this Bylaw.

#### 7. INSPECTION

- 7.1 Employees of the SRD and other persons appointed by the Chief Administrative Officer of the SRD are hereby appointed by the Board pursuant to Section 268 of the Local Government Act to administer the regulations of this bylaw.
- 7.2 Persons appointed under subsection 7.1 above, may enter, at all reasonable times, on any property to inspect and determine whether all regulations, prohibitions and requirements of this bylaw are being met.

#### SUITABILITY

- 8.1 The Approving Officer may refuse the subdivision or strata subdivision of any parcel of land pursuant to Section 85, Section 86 and Section 87 of the Land Title Act (LTA), which includes, but is not limited to instances where the approving officer considers:
  - that the deposit of the plan is against the public interest;
  - ii) that the subdivision does not conform to the following:
    - a) all applicable provisions of the Local Government Act;
    - b) all applicable municipal, regional district and improvement district bylaws regulating the subdivision of land and zoning;

### 9. COMPLIANCE WITH OTHER REGULATIONS

9.1 The Strathcona Regional District will review subdivision applications for compliance with all applicable regional district bylaws, including but not limited to applicable zoning bylaws, land use bylaws and the *Planning Procedures and Fees Bylaw*. Nothing contained within the regional district's bylaws, nor any approval provided by the regional district, shall relieve the owner of a subdivision from the responsibility to comply with other legislation.

PAGE 3

#### BYLAW NO. 64

#### PAGE 4

9.2 No subdivision shall be approved which would cause any existing building or structure, sewage disposal installation, or used source of potable water to contravene any bylaw or other regulation in force unless otherwise approved by the applicable approval authority.

#### 10. REQUIRED WORKS AND SERVICES

#### 10.1 Water

i) Where a property is within a local water service area, or where a community water system is available, or is being provided, every proposed subdivision which would create a minimum of one (1) additional parcel is required to connect to the water service as per district standards.

 In all subdivisions where a community water system is not available, each newly created parcel is required to be provided with a source of potable water to provincial standards.

#### 10.2 Sewage Disposal

- i) Where a property is within a local sewer service area, or where a community sanitary sewer system is available, or is being provided, every proposed subdivision which would create a minimum of one (1) additional parcel is required to connect each lot to the sanitary sewer system as per district standards.
- ii) In all subdivisions where a community sanitary sewer system is not available, each newly created parcel is required to be provided with an adequate onsite sewage disposal system or onsite sewage treatment facility as approved by the Municipal Sewerage Regulation, the Vancouver Island Health Authority (VIHA) or the *Environmental Management Act* as regulated by the Ministry of Environment (MOE).

#### 10.3 Roads

 All highways, including internal common strata roads, created through subdivision within the regional district and administered by the Ministry of Transportation and Infrastructure (MoT) shall be located, constructed and otherwise meet the standards of the MoT.

#### 11. MINIMUM LOT AREA REQUIREMENTS FOR ON-SITE SEWAGE DISPOSAL

Notwithstanding minimum lot area requirements as otherwise regulated by zoning or land use bylaw, to allow for adequate onsite sewage disposal, all new parcels created through subdivision that are not connected to a community sanitary sewage system are required to adhere to the following requirements:

11.1 All new parcels created through subdivision that are to be serviced by an on-site sewage disposal system must maintain a minimum one hectare (2.47 acre) parcel size requirement.

### 12. LOT AREA CONDITIONS

12.1 Where permitted by zoning or land use bylaw, lot area requirements may be reduced by a maximum of 5% per lot, provided that at the decreased size, all other applicable requirements can be satisfied.

PAGE 5

12.2 Where a regional district zoning or land use bylaw specifies a larger minimum lot area than specified within this bylaw, the larger parcel size requirement shall prevail.

#### 13. EXEMPTION TO LOT AREA REQUIREMENTS FOR THE CONSOLIDATION AND/OR LOT LINE ADJUSTMENT OF EXISTING PARCELS

Existing parcels which are smaller than permitted in these regulations may be considered for consolidation and/or lot line adjustment, provided that

- all parts of all new parcels are contiguous;
- ii) no additional parcels are created;
- iii) the degree of compliance with the area and frontage requirements of these regulations is not lessened on any new parcel.

#### 14. EXEMPTION TO LOT AREA REQUIREMENTS FOR LANDS WITHIN THE ALR

Lands designated as ALR subdividing under Section 946 'Subdivision to Provide Residence for a Relative' of the *Local Government Act* or 'Homesite Severance' provisions of the *Agricultural Land Reserve Act* are exempt from the minimum lot area requirements.

#### 15. MINIMUM FRONTAGE REQUIREMENTS

- 15.1 Unless otherwise indicated by a zoning or rural land use bylaw, frontage will be determined as follows:
  - i) The minimum frontage, being that portion of the lot that fronts onto a highway, shall be 10% of perimeter of the lot unless specified otherwise elsewhere in this bylaw.
  - ii) Lots with water (sea or lake) access shall be considered as having double frontage and shall meet the 10% frontage requirement for the portion of the lot fronting onto the highway and for the portion of the lot fronting on the water as well as a frontage to depth ratio of 1:3 on rectangular lots and an average width to average depth ratio of 1:3 on irregular shaped lots.
  - iii) Notwithstanding the above, the Regional Board, has the authority to reduce the required minimum frontage requirements in the following situations provided that at the decreased size, all other applicable requirements of this bylaw can be satisfied:
    - a) where a parcel features unusual terrain or configuration;
    - b) where additional road dedication is required above and beyond the roads necessary to serve the proposed lots;
    - where the required road dedication would prohibit a subdivision otherwise permitted by the specified minimum lot area; or
    - d) where the provision of a linear parkway is requested by the Regional District.

BYLAW NO. 64

PAGE 6

#### 15.2 Panhandle Lots

i)

The creation of panhandle lots will only be considered and permitted where not otherwise regulated by a zoning or rural land us bylaw or where permitted by such a bylaw and at the discretion of any one of the SRD officers in the following situations provided that all other applicable requirements of this bylaw can be satisfied:

a) where a parcel features unusual terrain or configuration;

b) or where the proposed lots would allow for more efficient land use.

ii) Notwithstanding the minimum lot frontage requirements as specified by this bylaw, where panhandles are permitted and created as an integral part of a parcel, the frontage shall not be the panhandle portion fronting on the highway, but shall be the width of the lot area fronting on the extension of the panhandle.

#### 16. **PROVISION OF PARKLAND**

Pursuant to the requirements of Section 941 of the Local Government Act, subdivision may trigger the provision of parkland to the SRD.

#### 17. EFFECTIVE DATE

This bylaw comes into effect on the 24<sup>th</sup> day of February, 2011.

18. TITLE

> This Bylaw No. 64 may be cited for all purposes as "Subdivision Servicing Standards Bylaw, 2010".

READ A FIRST TIME ON THE 25th DAY OF MAY, 2010

READ A SECOND TIME ON THE 25th DAY OF MAY, 2010

READ A THIRD TIME ON THE 25th DAY OF MAY, 2010

APPROVED UNDER SECTION 913 OF THE LOCAL GOVERNMENT ACT ON THE 23rd DAY **OF NOVEMBER, 2010** 

RECONSIDERED, FINALLY PASSED AND ADOPTED ON THE 24th DAY OF FEBRUARY, 2011

Chair

Corporate Officer



DOM: 0

Beds: 3

Lal NC Use:

Complex:

Balc SgFt:

Park SqFt:

Unit Incl: Assmt Incl: Shrd Am:

Pend Date:

www.bcoceanfront.com Shelley McKay\* 250-830-4435 Ed Handja\* 250-287-0011 theteam@bcoceanfront.com



ROYAL LEPAGE

Advance Realty Ltd. 888-286-1932 250-286-3293

SL8 Eagles Cove Campbell River BC V9W 4Z9 Eagles Cove. Ocean view Level **Dims/Pieces** Room MLS® No: 972311 \$465,000 Active residential/recreational home offering good Basement 22'10x30'0 Lower privacy and views over the forest and out to (Unfinished) (Unfin) Discovery Passage. The home features open-Bathroom 3-Piece Main concept living space on the main floor with a 9'3x11'8 Bedroom Main central wood stove. From the great room a Dining Room Main 7'10x8'0 sliding door leads to the ocean view deck. A 7'10v11'8 Kitchen Main bedroom and 3-piece bathroom are also on Living Room Main 14'1x15'4 this floor. Upstairs is a loft master bedroom, 4-Piece Bathroom Second second bedroom and 4-piece bathroom, plus access to a deck over the entry porch. The Bedroom Second 11'6x12'5 walk-out basement is partially finished and Bedroom 22'10x11'6 Second offers storage and workshop space. The home is serviced with propane and a solar power and generator system. A security system with video and audio is included in the offering. Eagles Cove strata amenities include domestic water and sewer, as well as foreshore access for boats. The development is gated at the main entrance for additional security. Forest MLS® No: 972311 List Price: \$465,000 service road access can be limited. Viewing by Status: Active Orig Price: \$465,000 appointment only, please respect community Area: Campbell River Sub Area: CR Campbell residents' privacy. **River North** Sold Price: Sub Type: Single Family Detached Title: Freehold/Strata Interior Baths: 2 Kitchens: 1 Fireplaces: 1 Storevs: 0 FinSqFt Total: 768 UnFin SqFt: 1,152 SqFt Total: 1,920 Addl Accom: Basement: Yes 4+pc Ensuites: 0 Beds or Dens: 3 Laundry: In House 2pc Ensuites: 0 3pc Ensuites: 0 Layout: Main Level Entry with Lower/Upper Lvl(s) Appl Incl: Dishwasher, Oven/Range Gas, Refrigerator Heating: Baseboard, Electric, Wood Cooling: None Intr Ftrs: Vaulted Ceiling(s) Exterior/Building Built (Est): 2012 Front Faces: Southeast Storeys: 0 Bldg Warranty: Construction: Frame Wood, Insulation: Ceiling, Foundation: Poured Concrete Roof: Metal Insulation: Walls Access: Marine, Road: Unpaved Bldg Style: West Coast Exterior Ftrs: Balcony/Deck Lot Lot SqFt: 14,810 Lot Acres: 0.34 Dimensions: Shape: Park Type: Open Park Spcs: 4 View: Ocean Waterfront: Water: Cooperative, Well: Drilled Carport Spcs: 0 Garage Spcs: 0 Sewer: Septic System Restrictions: Services: Lot Ftrs: Foreshore Rights, Marina Nearby, Private, Quiet Area, Recreation Nearby, Rural Setting, Walk on Waterfront Legal/Public Records Assessed: \$591,000 Assess Yr: 2024 Taxes: \$1,569 Tax Year: 2023 PID: 027-216-748 Roll No: 19210.35 Zoning: SD-64 Zone Desc: Rural Plan Number: Lot: Block: District Lot: Land District: Legal Description: Strata Lot 8 District Lot 1677 Sayward District Strata Plan VIS6384 together with an interest in the common property in proportion to the unit entitlement of the Strtata Lot as shown on Form V. (See Plan as to limited access). Strata Strata/Pad Fee: \$66 Strata/Pad Fee Year: 2024 Prop Mgr: Pacific Quorum Mgr Phone: Bldgs/Cmplx: 0 Str Lots/Cmplx: 32 Str Lots/Bldg: 0 Patio SqFt: LCP SqFt: Stor SqFt: Park Ind: 0 Park Cmn Sp: 0 Park LCP Spc: 0 Depr Rpt?: No Plan Type: Bare Land Lvls in Unit: 0 Unit's Level: Subdivision Name: Eagles Cove Rent Allwd?: Unrestricted Yngst Age: 0 Pets Allwd: Cats, Dogs See Bylaws BBOs Allwd: Yes See Bylaws Smoking Byl: No See Bylaws

15

# The BC Oceanfront Real Estate Team



Shelley McKay Personal Real Estate Corporation 250-830-4435



Zoning: SD-64 Strathona Regional District

Taxes (2023): \$1,569

Longitude: 49°59'N Latitude: 125°39W

## www.bcoceanfront.com

ROYAL LEPAGE Advance Realty (CampblRiv)

972 Shoppers Row Campbell River, BC V9W 2C5

> 250-286-3293 1-888-286-1932

Best efforts have been made to provide the most current and accurate information from sources believed to be reliable. Buyers should verify any information that is important to them to their sole satisfaction.





Ed Handja Personal Real Estate Corporation 250-287-0011